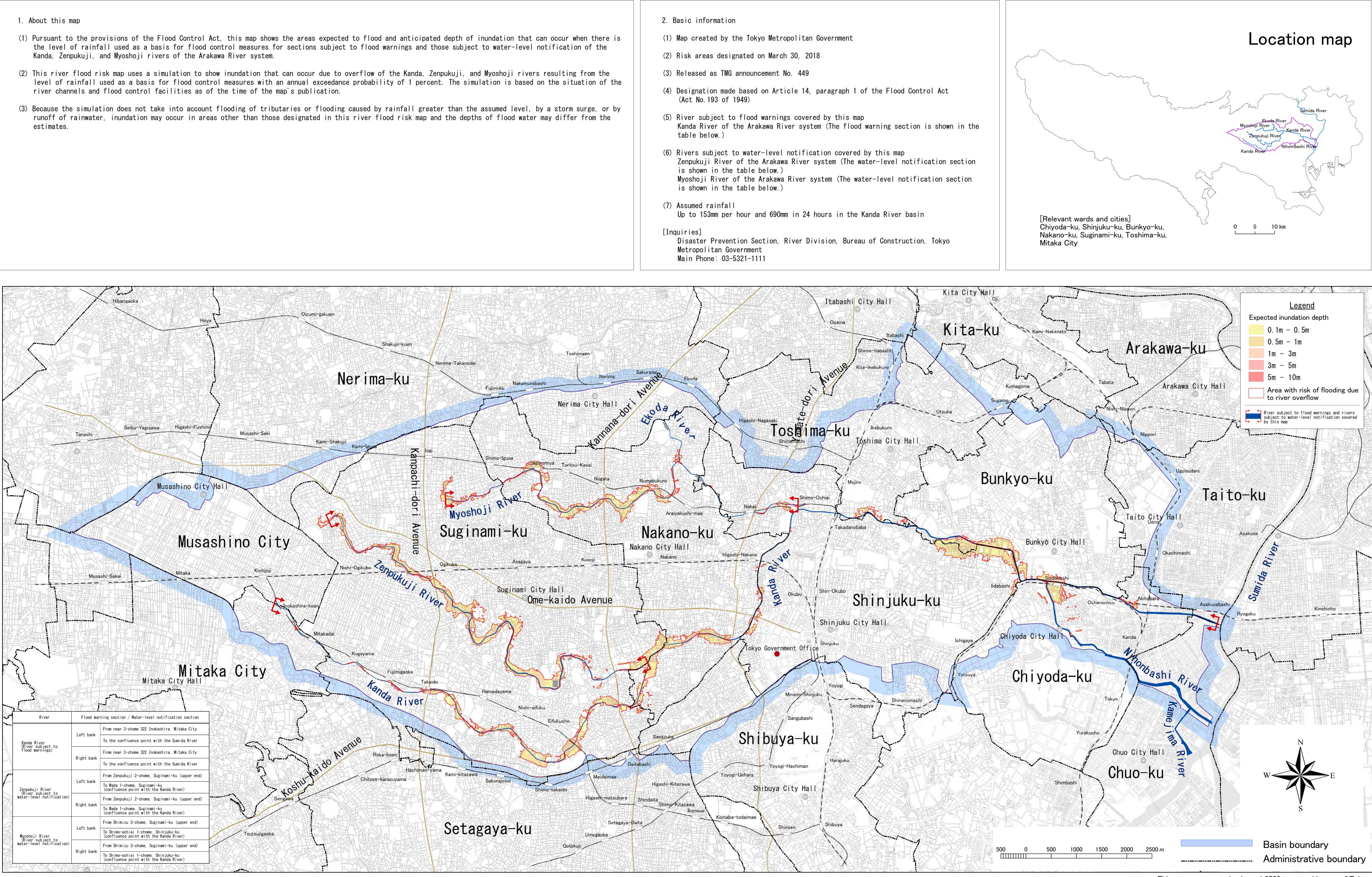
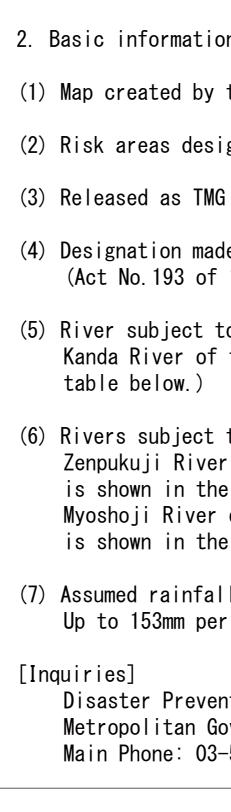
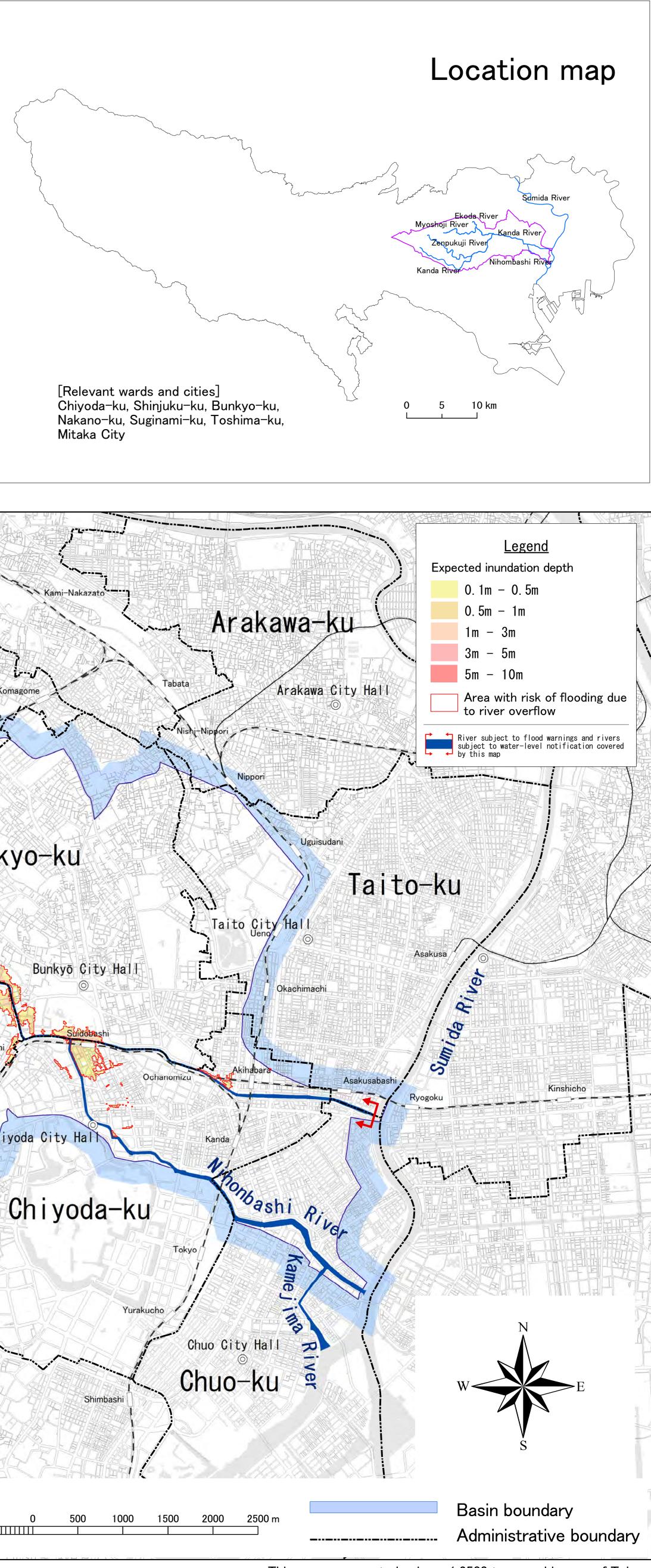
- Kanda, Zenpukuji, and Myoshoji rivers of the Arakawa River system.
- estimates.



Map of Areas With Risk of Flooding Due to Overflow of the Kanda, Zenpukuji, and Myoshoji Rivers of the Arakawa River System (estimated high rainfall)





This map was created using a 1:2500 topographic map of Tokyo. (Approval number) 29-toshikikou-464