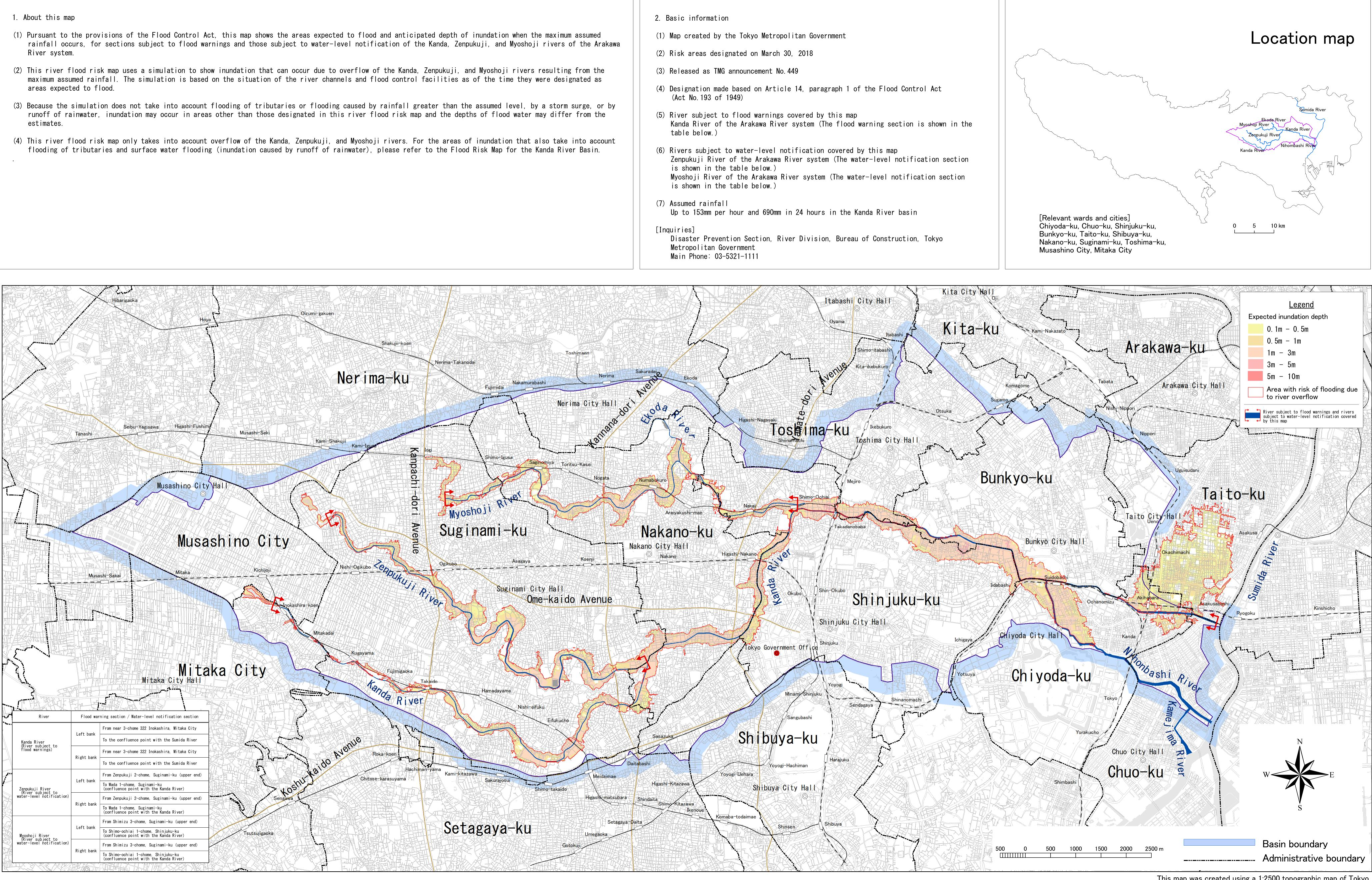
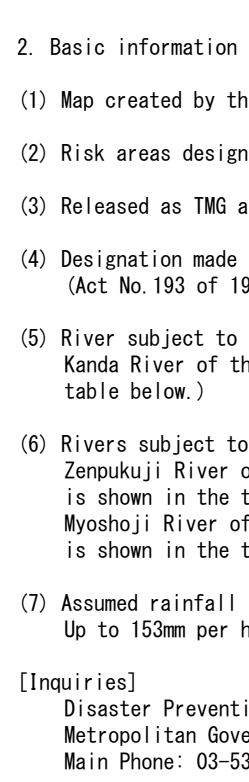
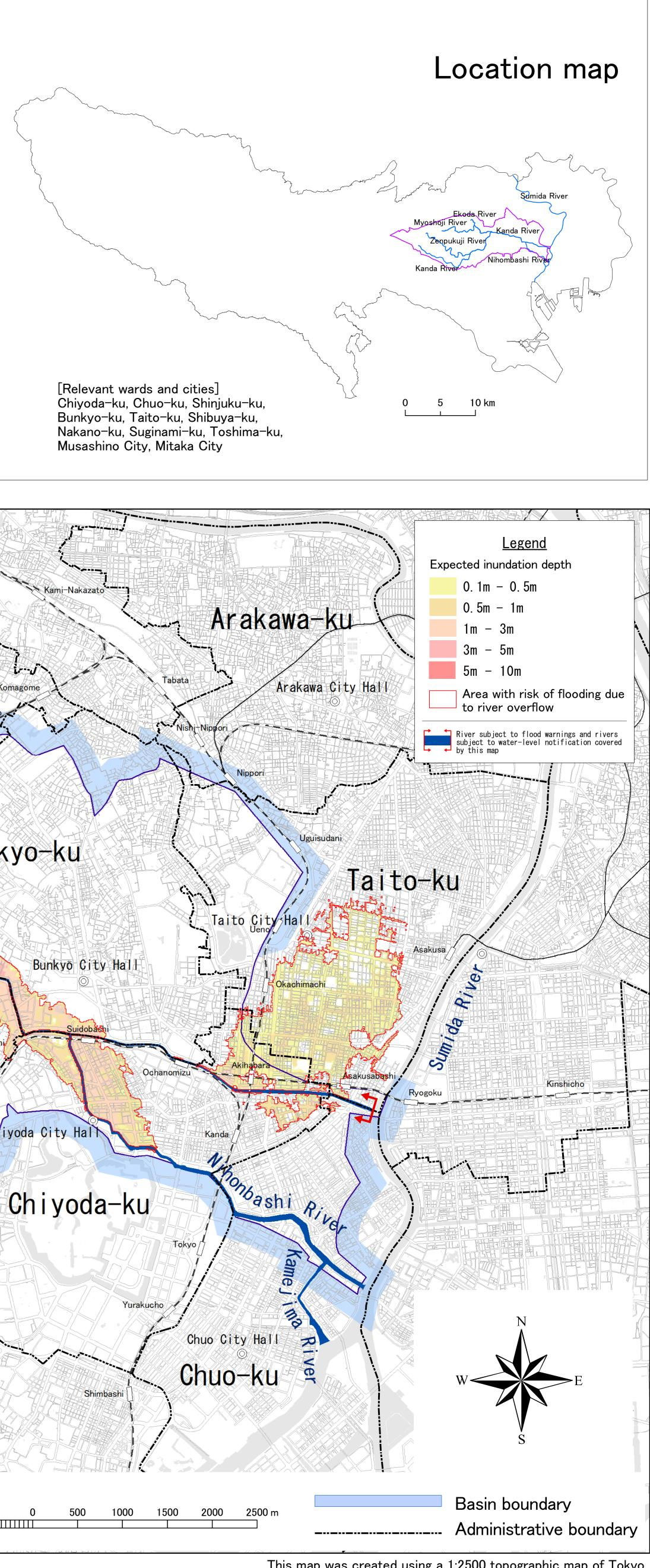
- River system.
- areas expected to flood.



## Map of Areas With Risk of Flooding Due to Overflow of the Kanda, Zenpukuji, and Myoshoji Rivers of the Arakawa River System (maximum assumed rainfall)





This map was created using a 1:2500 topographic map of Tokyo. (Approval number) 29-toshikikou-464